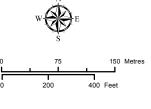


— Existing Easement R/W

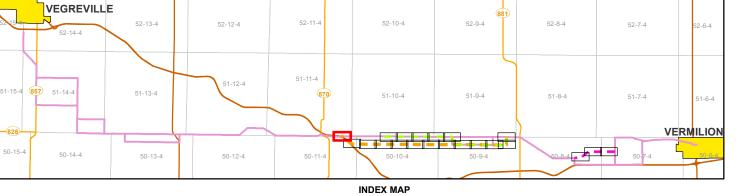
CREDIT NOTES

Alberta Data Partnerships, Government of Alberta, Government of Canada, IHS Markit Imagery: ©2017 Airbus Defence and Space, Licensed by Planet Labs Geomatics Corp. geomatics, planet.com



NOTES: - Only facilities in the vicinity of the project are shown. - Several routes are shown, but only one will be built.

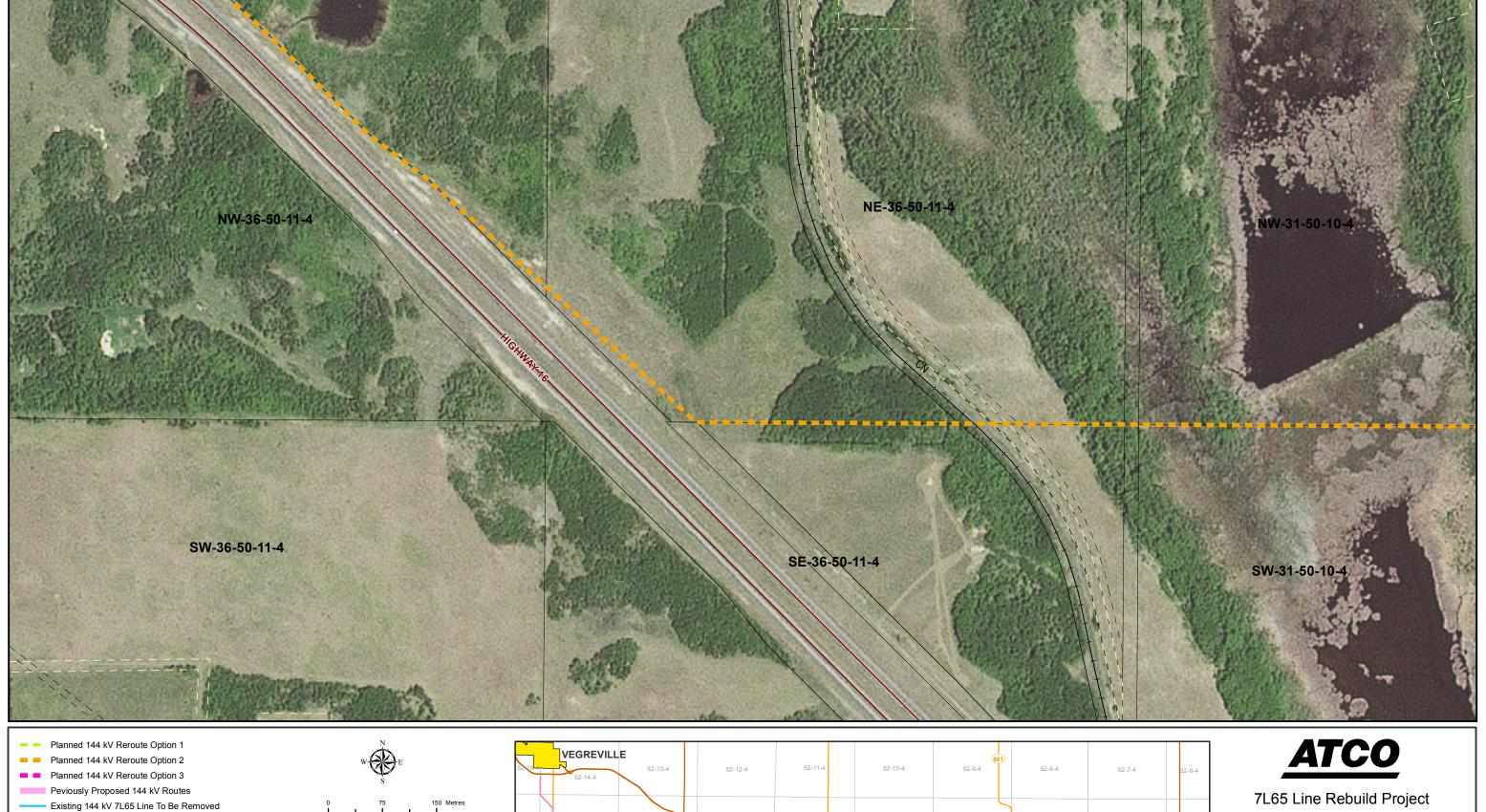
This map is the property of ATCO. This map is not intended to be used in place of Alberta One Call. Always practice extreme caution when near power lines!

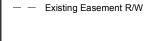


7L65 Line Rebuild Project

PLANNED RE-ROUTES MOSAIC DETAILED MAP 1 of 21

August 2019





CREDIT NOTES

Residence

----- Existing Access Road NOTES:
- Only facilities in the vicinity of the

project are shown.

- Several routes are shown, but only one will be built.

This map is the property of ATCO. This map is not intended to be used in place of Alberta One Call. Always practice extreme caution when near power lines!

51-13-4 51-8-4 51-7-4 VERMILION 50-14-4 50-13-4 50-12-4 INDEX MAP

PLANNED RE-ROUTES MOSAIC **DETAILED MAP 2 of 21**

August 2019





Planned 144 kV Reroute Option 3

Peviously Proposed 144 kV Routes

Existing 144 kV 7L65 Line To Be Removed

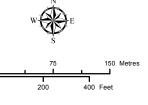
----- Existing Access Road

Residence

— Existing Easement R/W

CREDIT NOTES

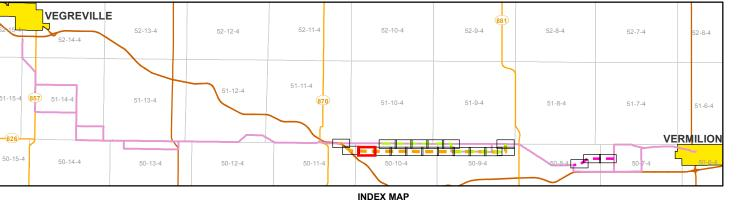
Alberta Data Partnerships, Government of Alberta, Government of Canada, IHS Markit Imagery: ©2017 Airbus Defence and Space, Licensed by Planet Labs Geomatics Corp., geomatics, planet.com



NOTES: - Only facilities in the vicinity of the project are shown. - Several routes are shown, but only one will be built.

This map is the property of ATCO. This map is not intended to be used in place of Alberta One Call.

Always practice extreme caution when near power lines!

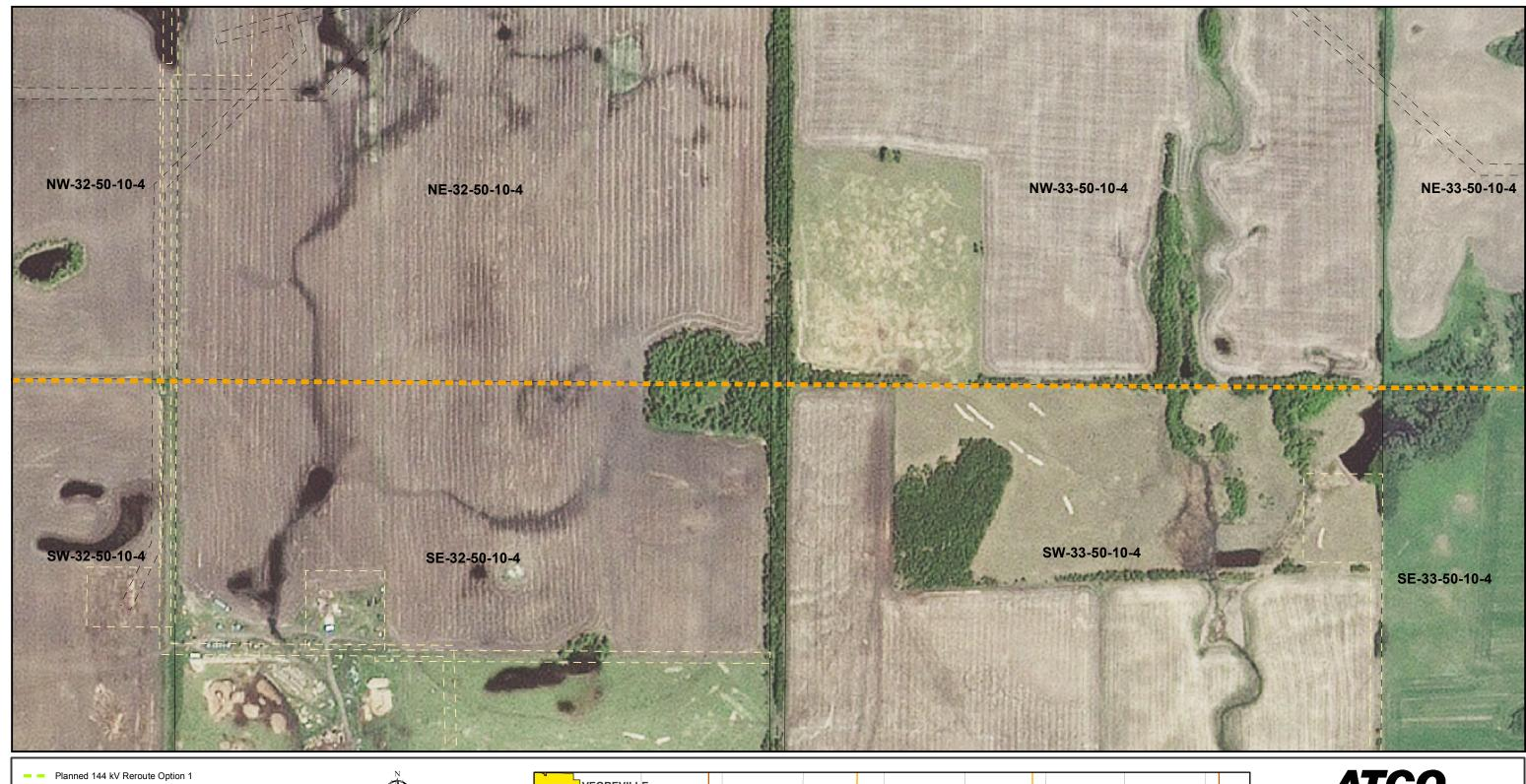


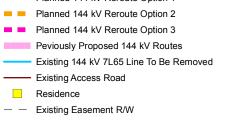
ATCO

7L65 Line Rebuild Project

PLANNED RE-ROUTES MOSAIC DETAILED MAP 3 of 21

August 2019





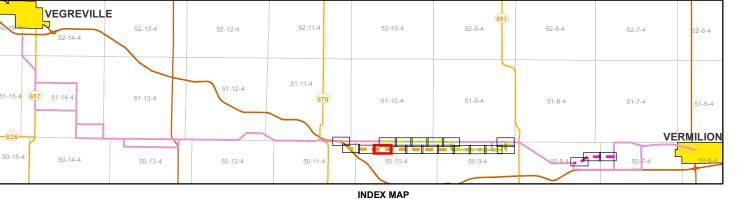
CREDIT NOTES

0 75 150 Metres

NOTES:
- Only facilities in the vicinity of the project are shown.
- Several routes are shown, but only one will be built.

This map is the property of ATCO. This map is not intended to be used in place of Alberta One Call.

Always practice extreme caution when near power lines!

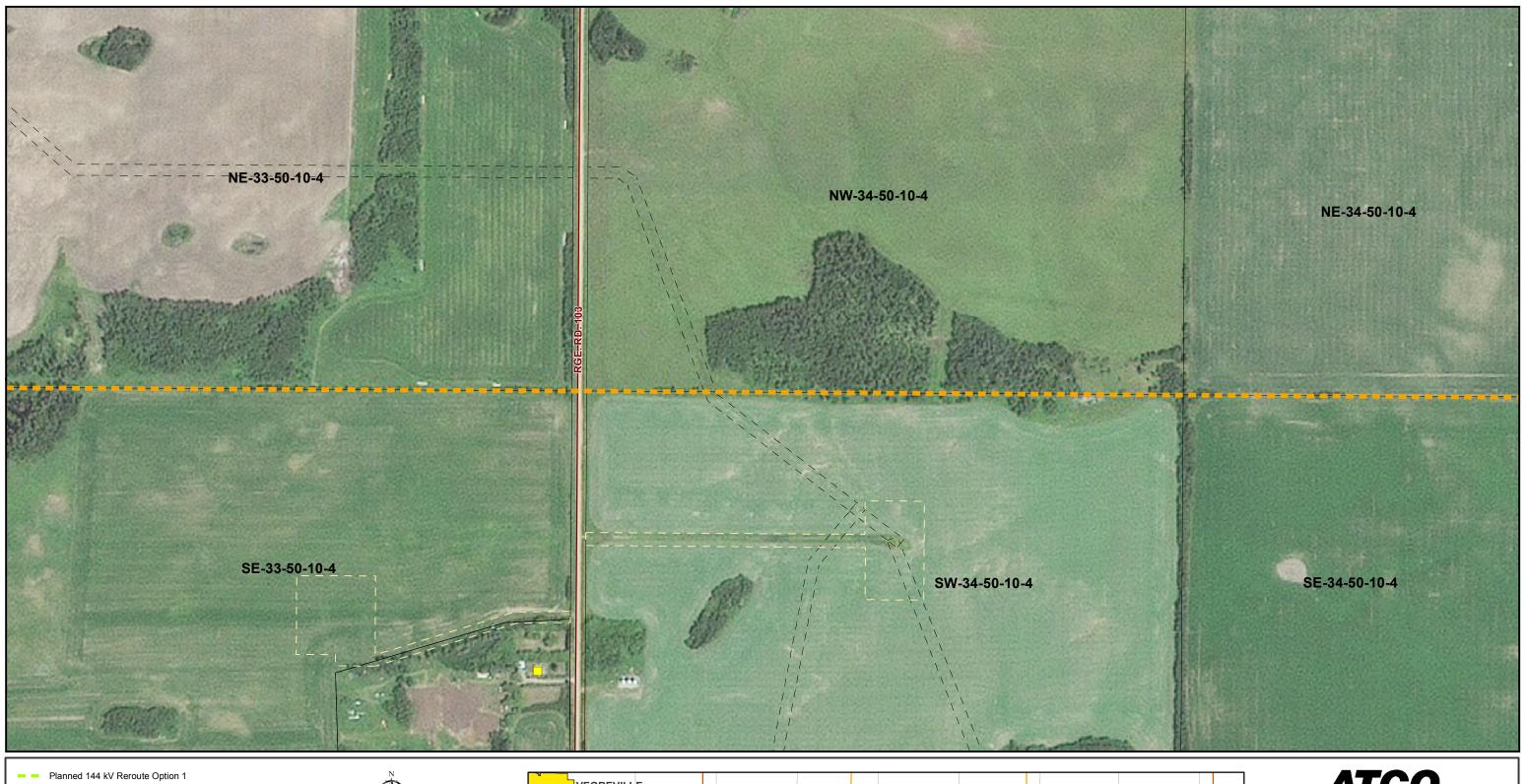


ATCO

7L65 Line Rebuild Project

PLANNED RE-ROUTES MOSAIC DETAILED MAP 4 of 21

August 2019





Planned 144 kV Reroute Option 2

Planned 144 kV Reroute Option 3

Peviously Proposed 144 kV Routes Existing 144 kV 7L65 Line To Be Removed

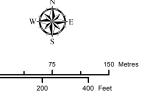
----- Existing Access Road

Residence

— Existing Easement R/W

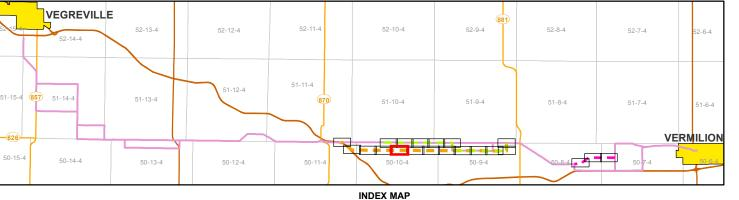
CREDIT NOTES

Alberta Data Partnerships, Government of Alberta, Government of Canada, IHS Markit Imagery: ©2017 Airbus Defence and Space, Licensed by Planet Labs Geomatics Corp., geomatics, planet.com



NOTES: - Only facilities in the vicinity of the project are shown. - Several routes are shown, but only one will be built.

This map is the property of ATCO. This map is not intended to be used in place of Alberta One Call. Always practice extreme caution when near power lines!

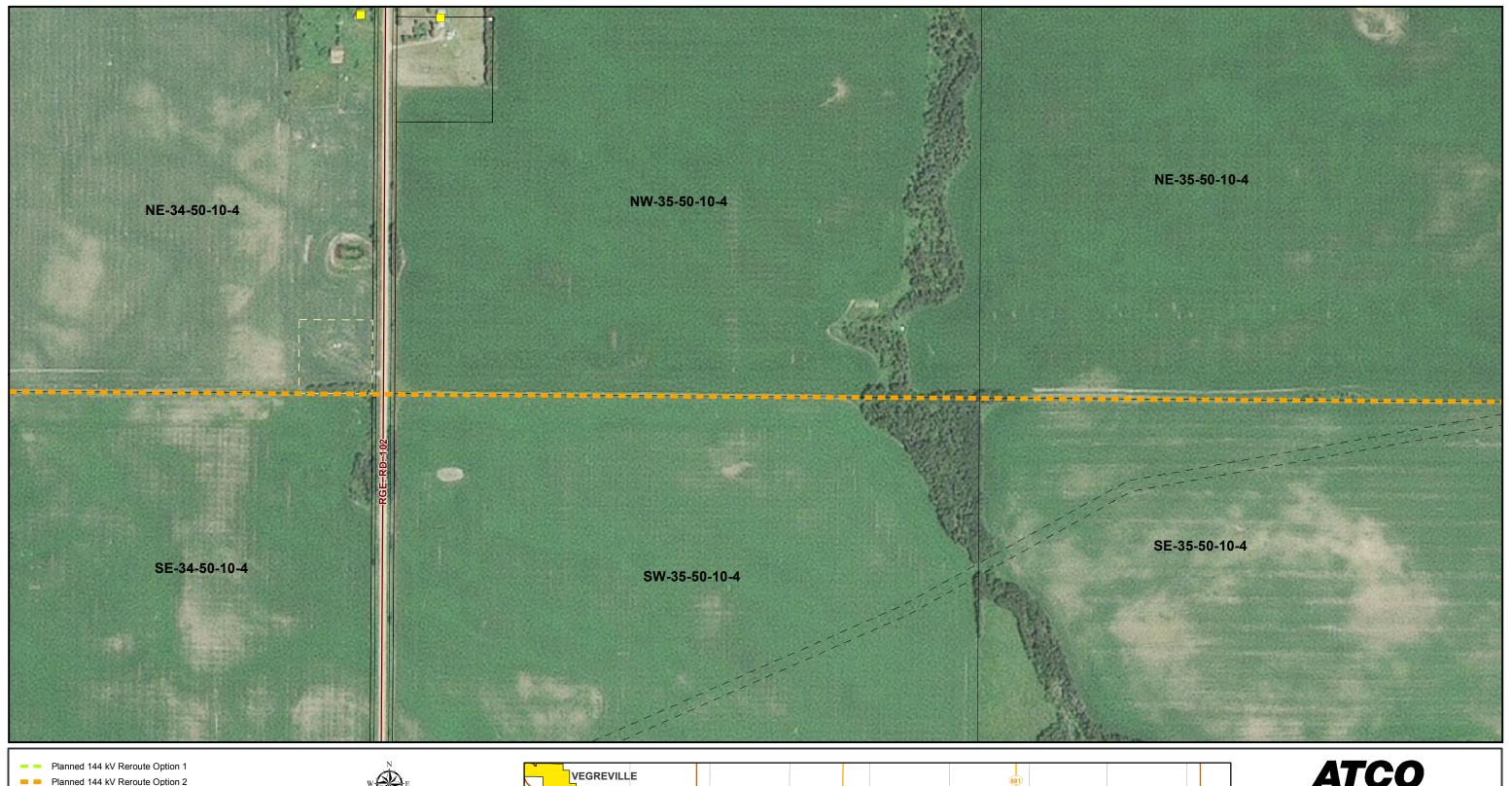


ATCO

7L65 Line Rebuild Project

PLANNED RE-ROUTES MOSAIC **DETAILED MAP 5 of 21**

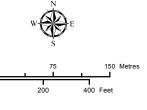
August 2019





CREDIT NOTES

Alberta Data Partnerships, Government of Alberta, Government of Canada, IHS Markit Imagery: ©2017 Airbus Defence and Space, Licensed by Planet Labs Geomatics Corp., geomatics, planet.com



NOTES: - Only facilities in the vicinity of the project are shown. - Several routes are shown, but only one will be built.

This map is the property of ATCO. This map is not intended to be used in place of Alberta One Call. Always practice extreme caution when near power lines!

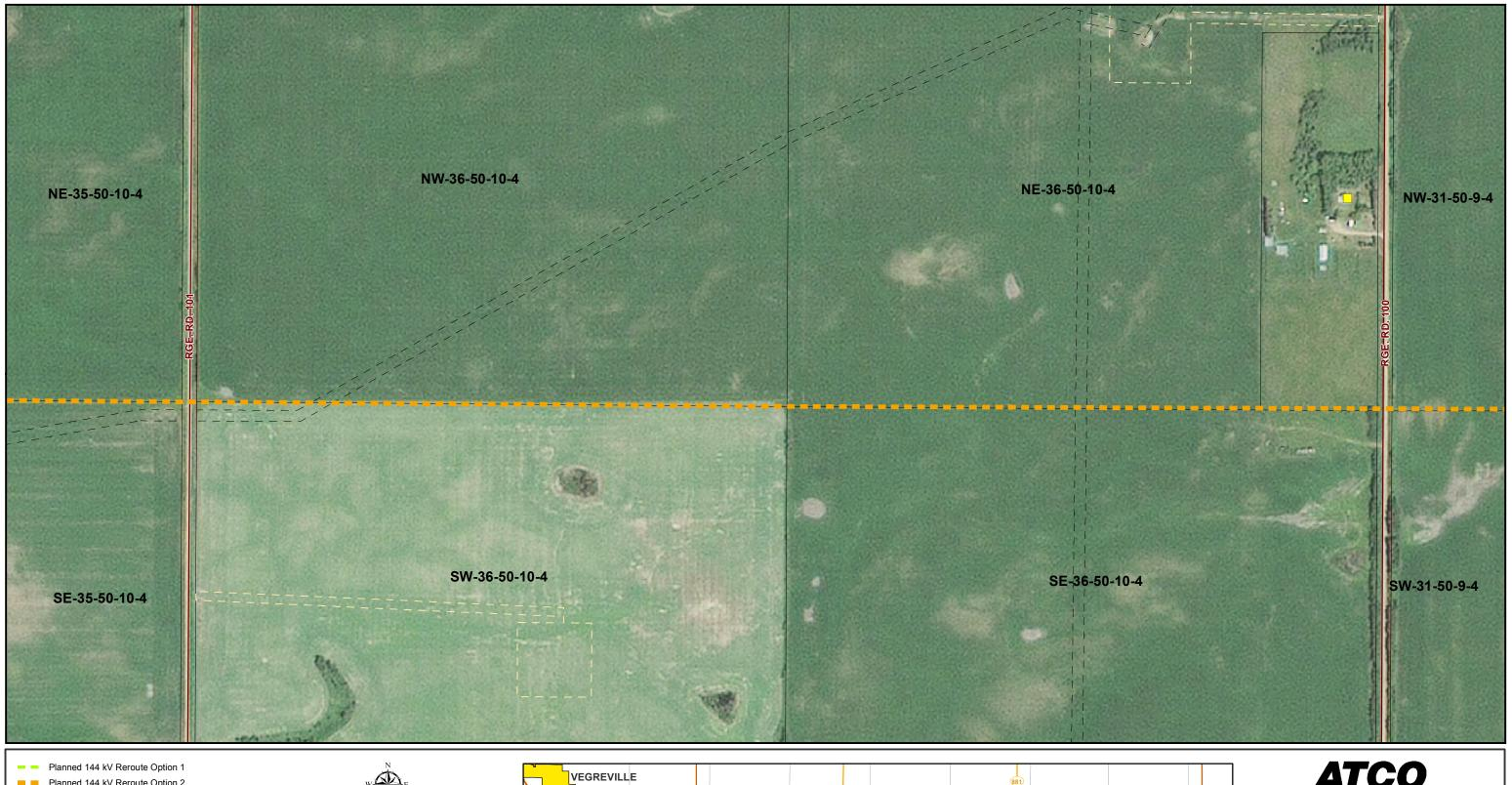


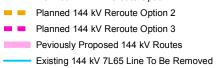
ATCO

7L65 Line Rebuild Project

PLANNED RE-ROUTES MOSAIC **DETAILED MAP 6 of 21**

August 2019





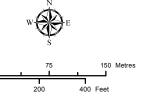
----- Existing Access Road

Residence

— Existing Easement R/W

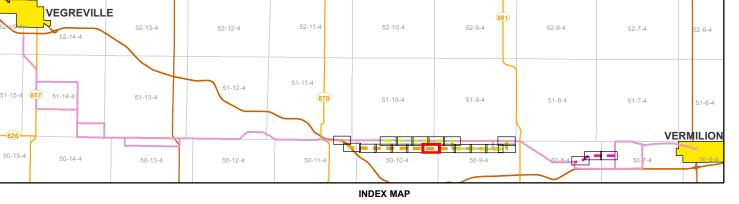
CREDIT NOTES

Alberta Data Partnerships, Government of Alberta, Government of Canada, IHS Markit Imagery: @2017 Airbus Defence and Space, Licensed by Planet Labs Geomatics Corp., geomatics.planet.com



NOTES: - Only facilities in the vicinity of the project are shown. - Several routes are shown, but only one will be built.

This map is the property of ATCO. This map is not intended to be used in place of Alberta One Call. Always practice extreme caution when near power lines!

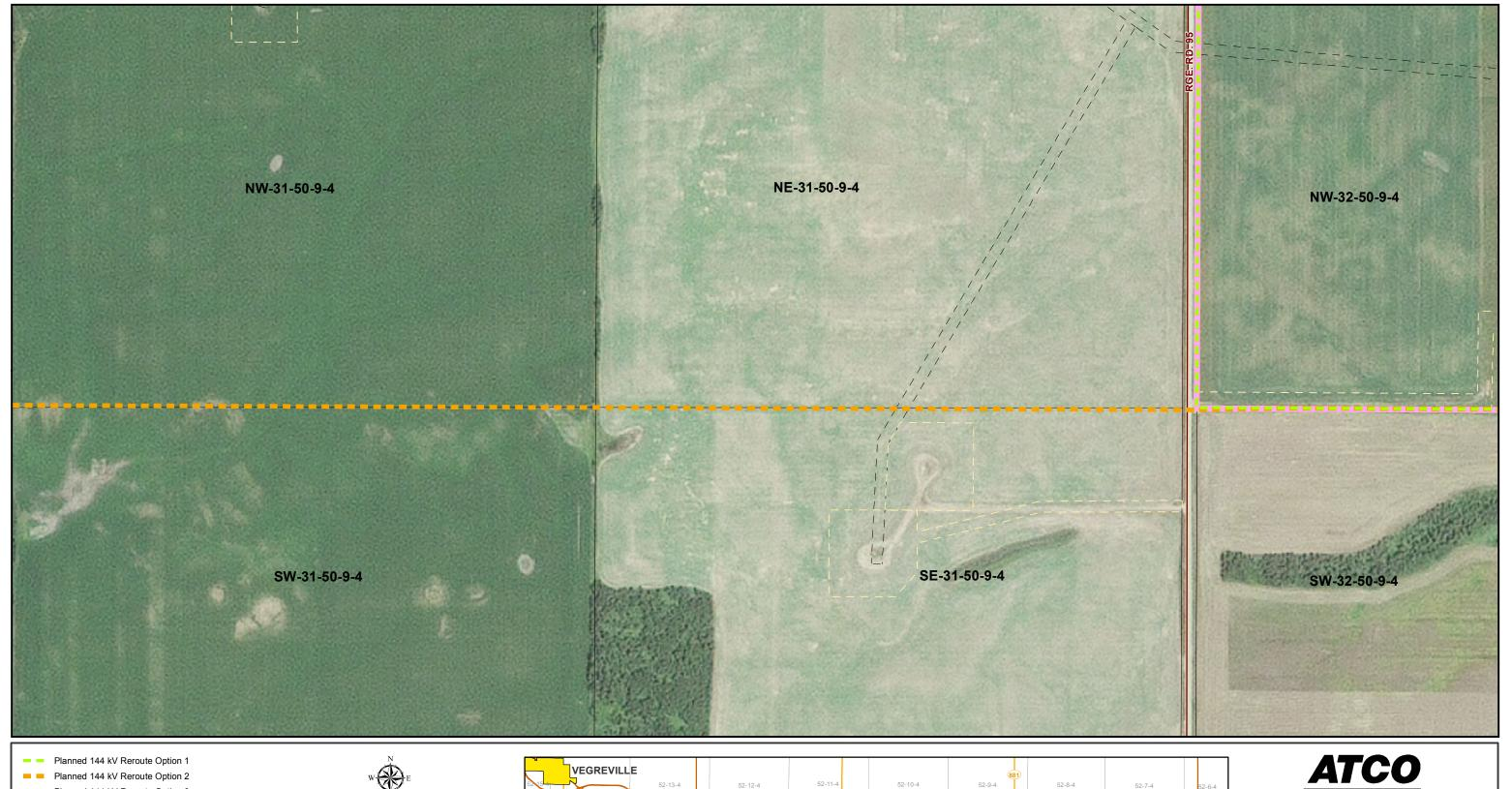



ATCO

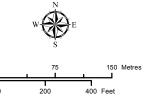
7L65 Line Rebuild Project

PLANNED RE-ROUTES MOSAIC **DETAILED MAP 7 of 21**

August 2019

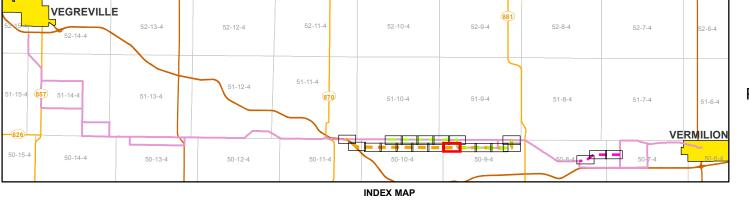






NOTES:
- Only facilities in the vicinity of the project are shown. - Several routes are shown, but only one will be built.

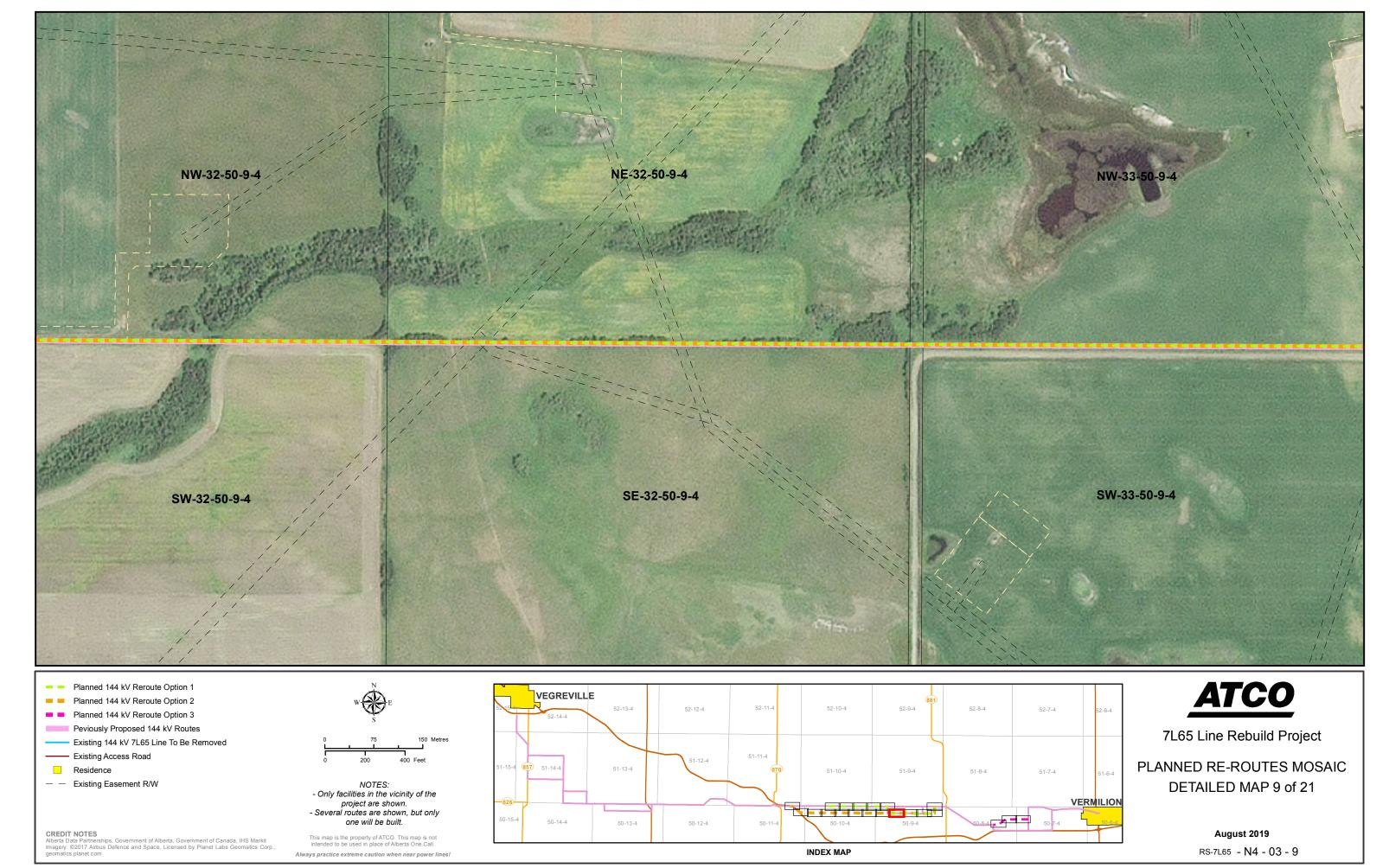
This map is the property of ATCO. This map is not intended to be used in place of Alberta One Call. Always practice extreme caution when near power lines!

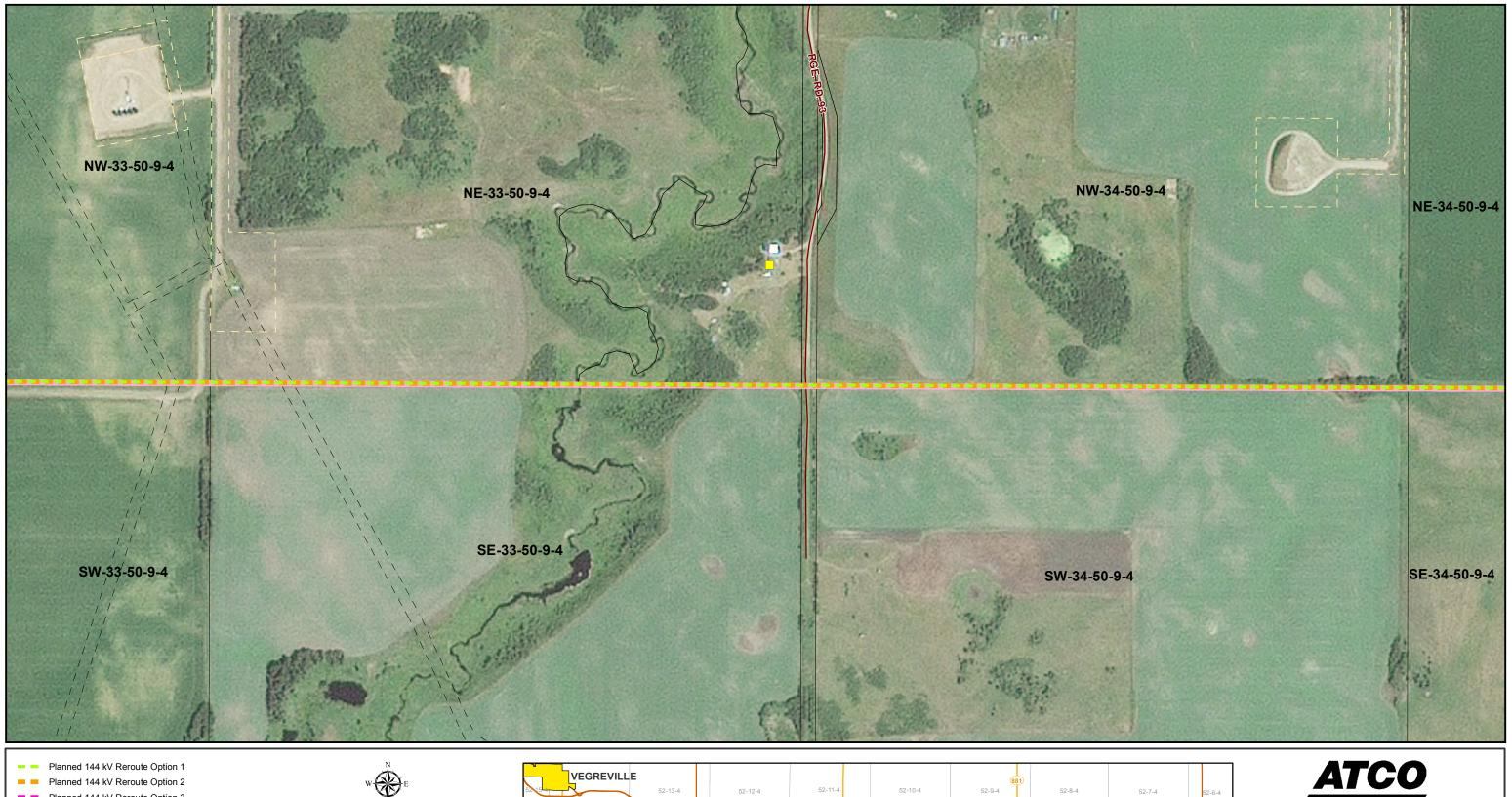


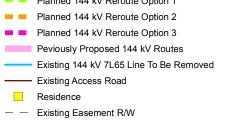
7L65 Line Rebuild Project

PLANNED RE-ROUTES MOSAIC **DETAILED MAP 8 of 21**

August 2019



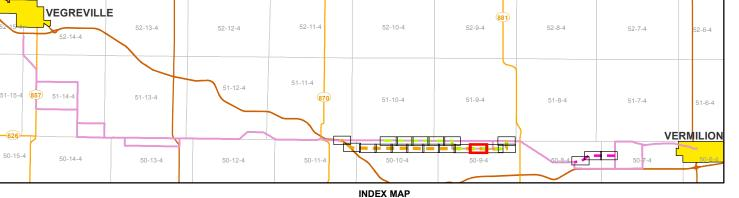




CREDIT NOTES

NOTES:
- Only facilities in the vicinity of the project are shown.
- Several routes are shown, but only one will be built.

This map is the property of ATCO. This map is not intended to be used in place of Alberta One Call. Always practice extreme caution when near power lines!



7L65 Line Rebuild Project

PLANNED RE-ROUTES MOSAIC DETAILED MAP 10 of 21

August 2019



----- Existing Access Road Residence — Existing Easement R/W

CREDIT NOTES Alberta Data Partnerships, Government of Alberta, Government of Canada, IHS Markit Imagery: ©2017 Airbus Defence and Space, Licensed by Planet Labs Geomatics Corp. geomatics, planet.com

NOTES:
- Only facilities in the vicinity of the project are shown. - Several routes are shown, but only one will be built.

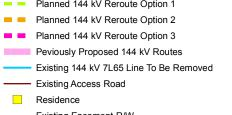
This map is the property of ATCO. This map is not intended to be used in place of Alberta One Call. Always practice extreme caution when near power lines!



PLANNED RE-ROUTES MOSAIC DETAILED MAP 11 of 21

August 2019



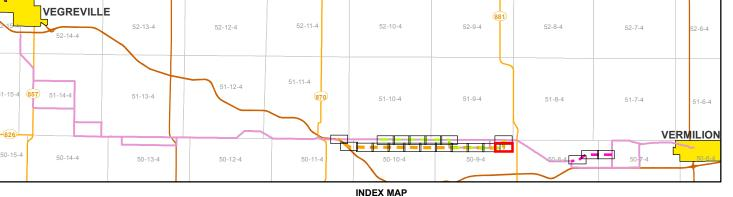


— Existing Easement R/W

CREDIT NOTES

NOTES: - Only facilities in the vicinity of the project are shown. - Several routes are shown, but only one will be built.

This map is the property of ATCO. This map is not intended to be used in place of Alberta One Call. Always practice extreme caution when near power lines!



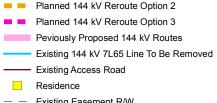
ATCO

7L65 Line Rebuild Project

PLANNED RE-ROUTES MOSAIC DETAILED MAP 12 of 21

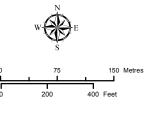
August 2019





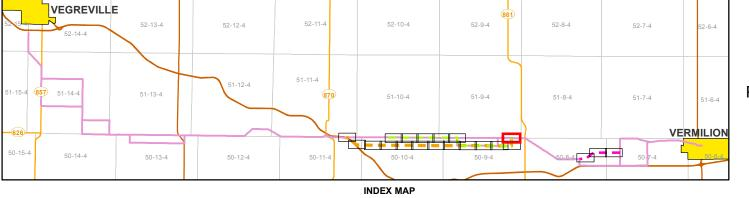
— Existing Easement R/W

CREDIT NOTES Alberta Data Partnerships, Government of Alberta, Government of Canada, IHS Markit Imagery: ©2017 Airbus Defence and Space, Licensed by Planet Labs Geomatics Corp., geomatics, planet.com



NOTES:
- Only facilities in the vicinity of the project are shown. - Several routes are shown, but only one will be built.

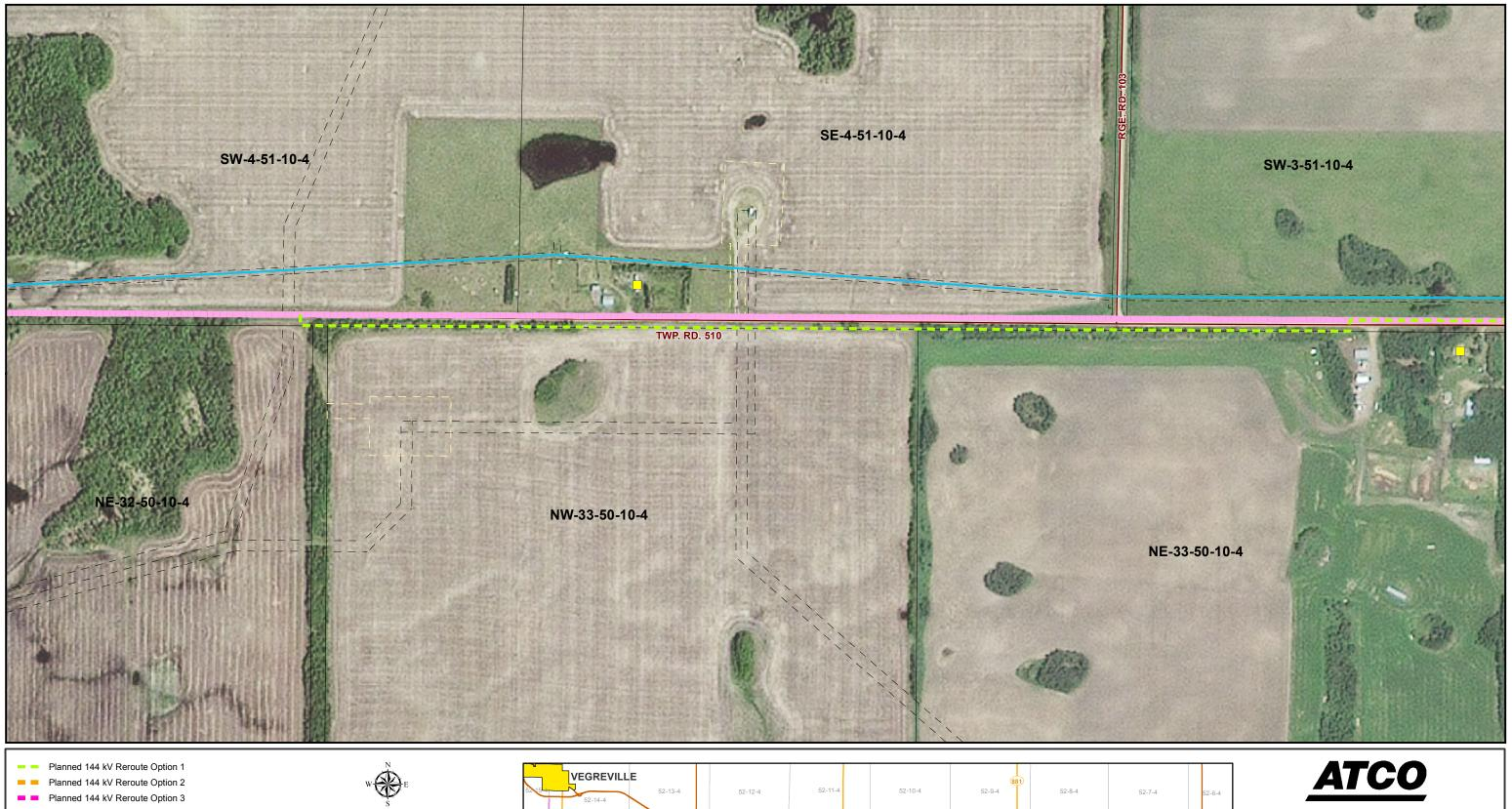
This map is the property of ATCO. This map is not intended to be used in place of Alberta One Call. Always practice extreme caution when near power lines!

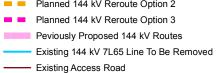


7L65 Line Rebuild Project

PLANNED RE-ROUTES MOSAIC DETAILED MAP 13 of 21

August 2019



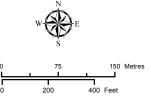


Residence

— Existing Easement R/W

CREDIT NOTES

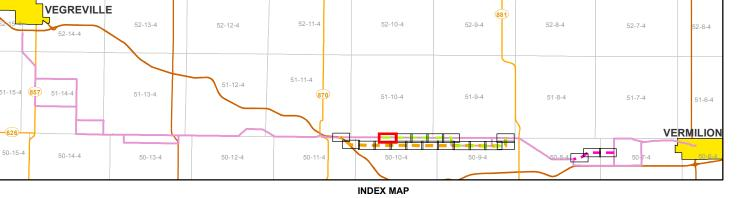
Alberta Data Partnerships, Government of Alberta, Government of Canada, IHS Markit Imagery: ©2017 Airbus Defence and Space, Licensed by Planet Labs Geomatics Corp., geomatics, planet.com



NOTES: - Only facilities in the vicinity of the project are shown. - Several routes are shown, but only one will be built.

This map is the property of ATCO. This map is not intended to be used in place of Alberta One Call.

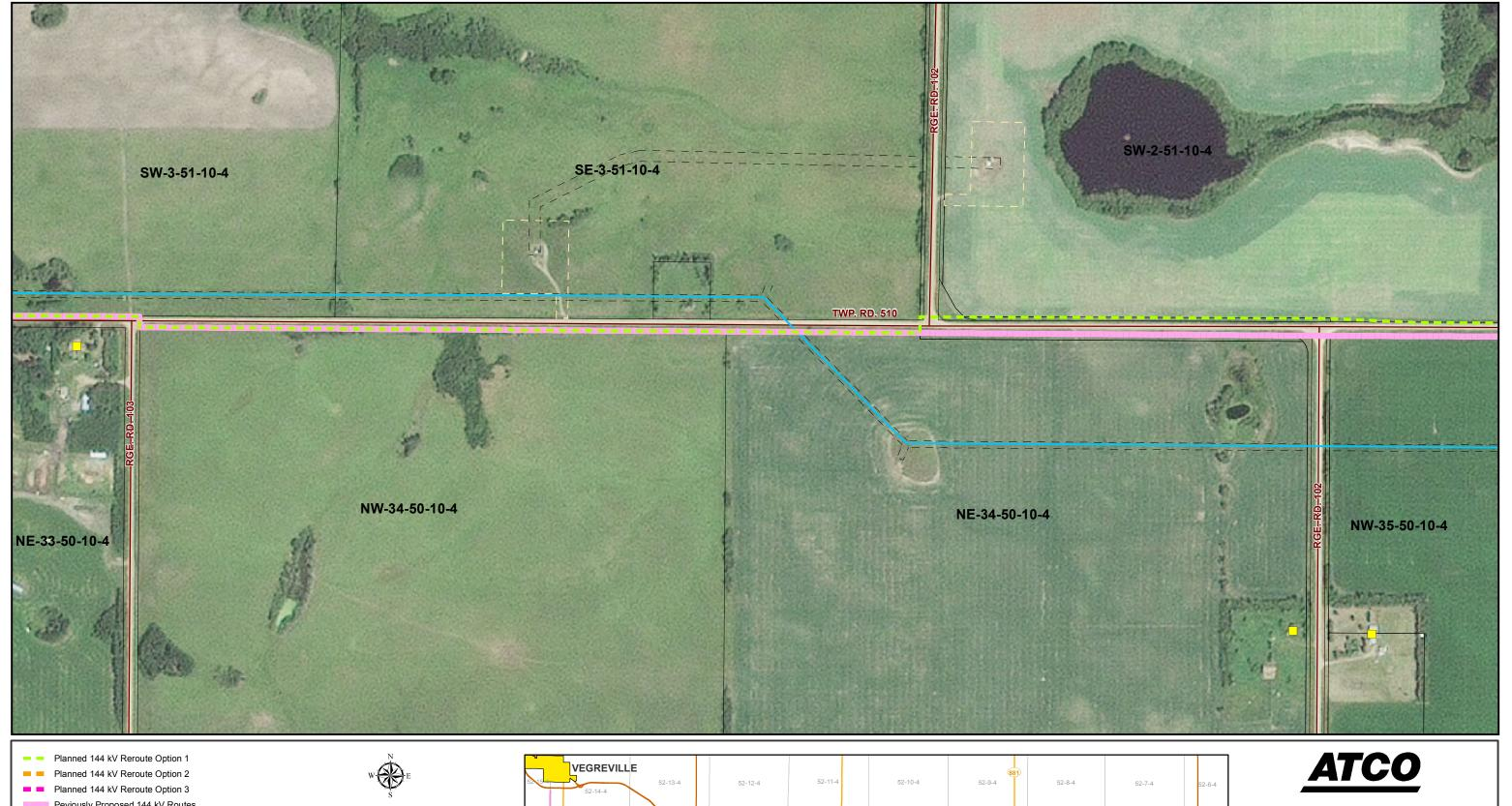
Always practice extreme caution when near power lines!

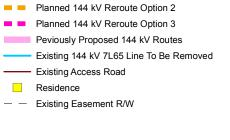


7L65 Line Rebuild Project

PLANNED RE-ROUTES MOSAIC
DETAILED MAP 14 of 21

August 2019



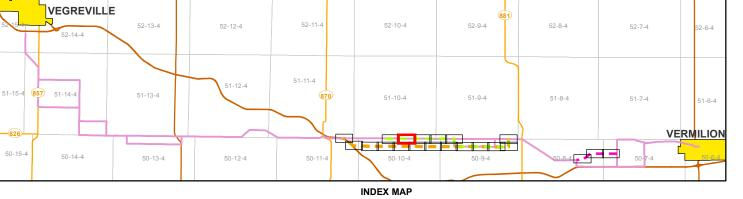


75 150 Metres

NOTES:
- Only facilities in the vicinity of the project are shown.
- Several routes are shown, but only one will be built.
This map is the property of ATCO. This map is not

This map is the property of ATCO. This map is not intended to be used in place of Alberta One Call.

Always practice extreme caution when near power lines!

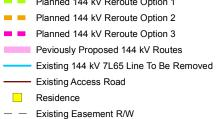


7L65 Line Rebuild Project

PLANNED RE-ROUTES MOSAIC
DETAILED MAP 15 of 21

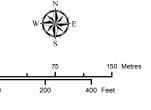
August 2019





J

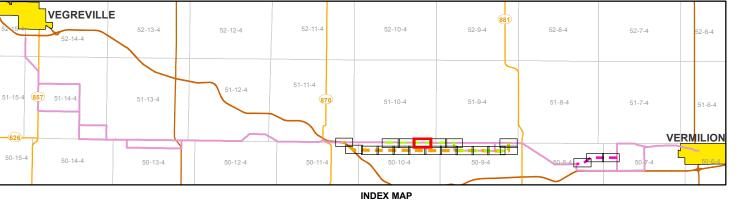
CREDIT NOTES
Alberta Data Partnerships, Government of Alberta, Government of Canada, IHS Markit Imagery: @2017 Airbus Defence and Space, Licensed by Planet Labs Geomatics Corp. geomatics, planet.com



NOTES: - Only facilities in the vicinity of the project are shown. - Several routes are shown, but only one will be built.

This map is the property of ATCO. This map is not intended to be used in place of Alberta One Call.

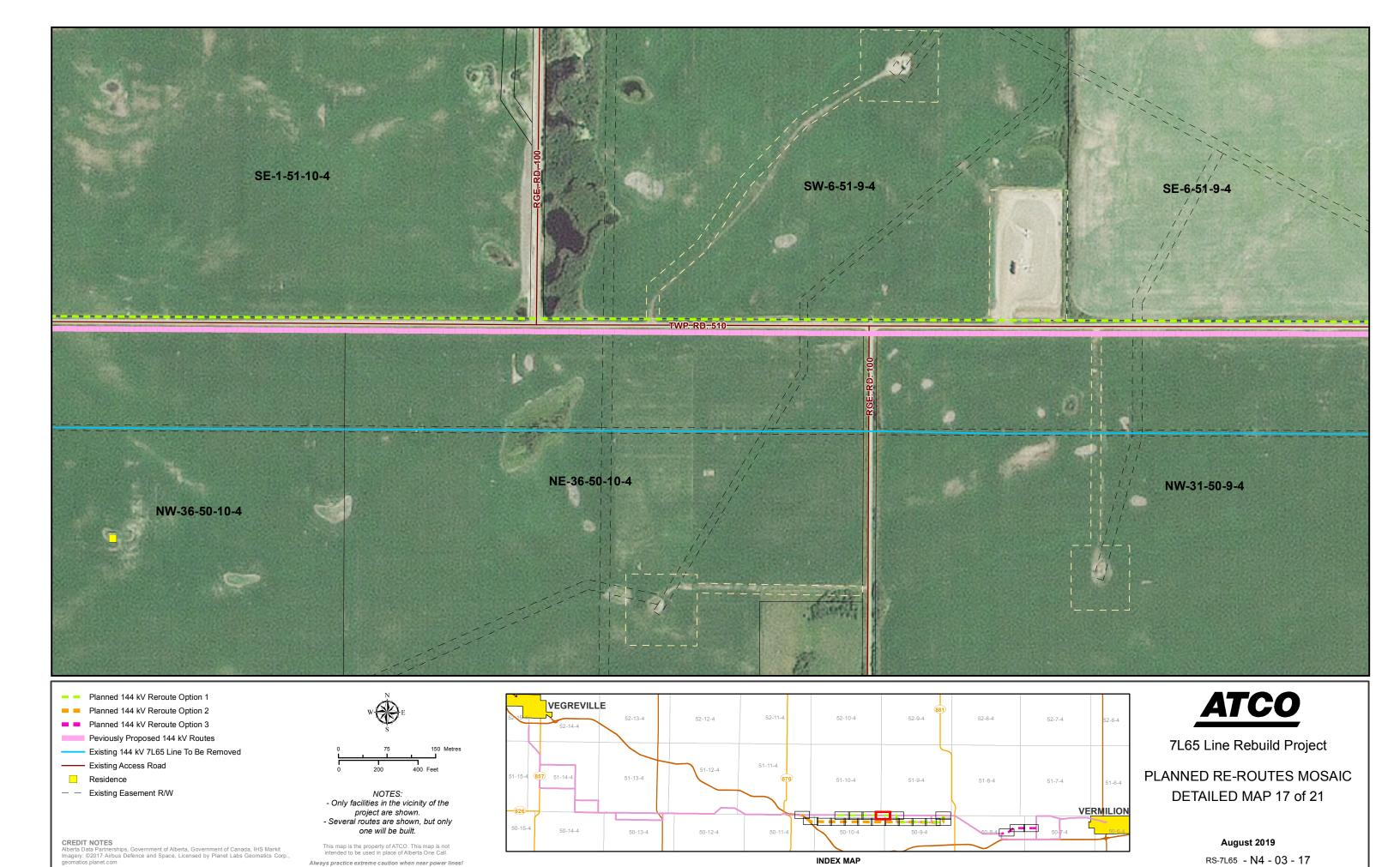
Always practice extreme caution when near power lines!



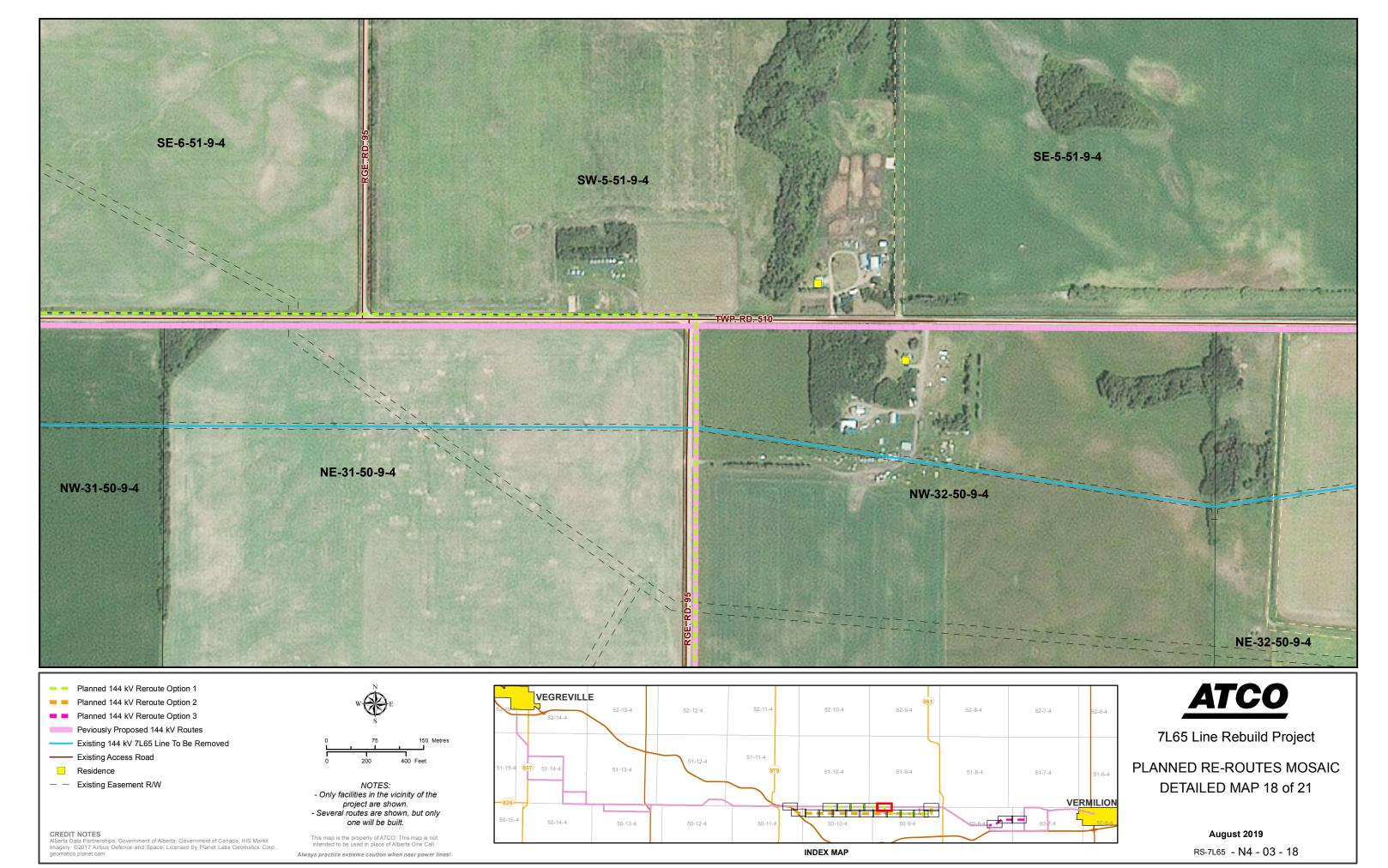
7L65 Line Rebuild Project

PLANNED RE-ROUTES MOSAIC
DETAILED MAP 16 of 21

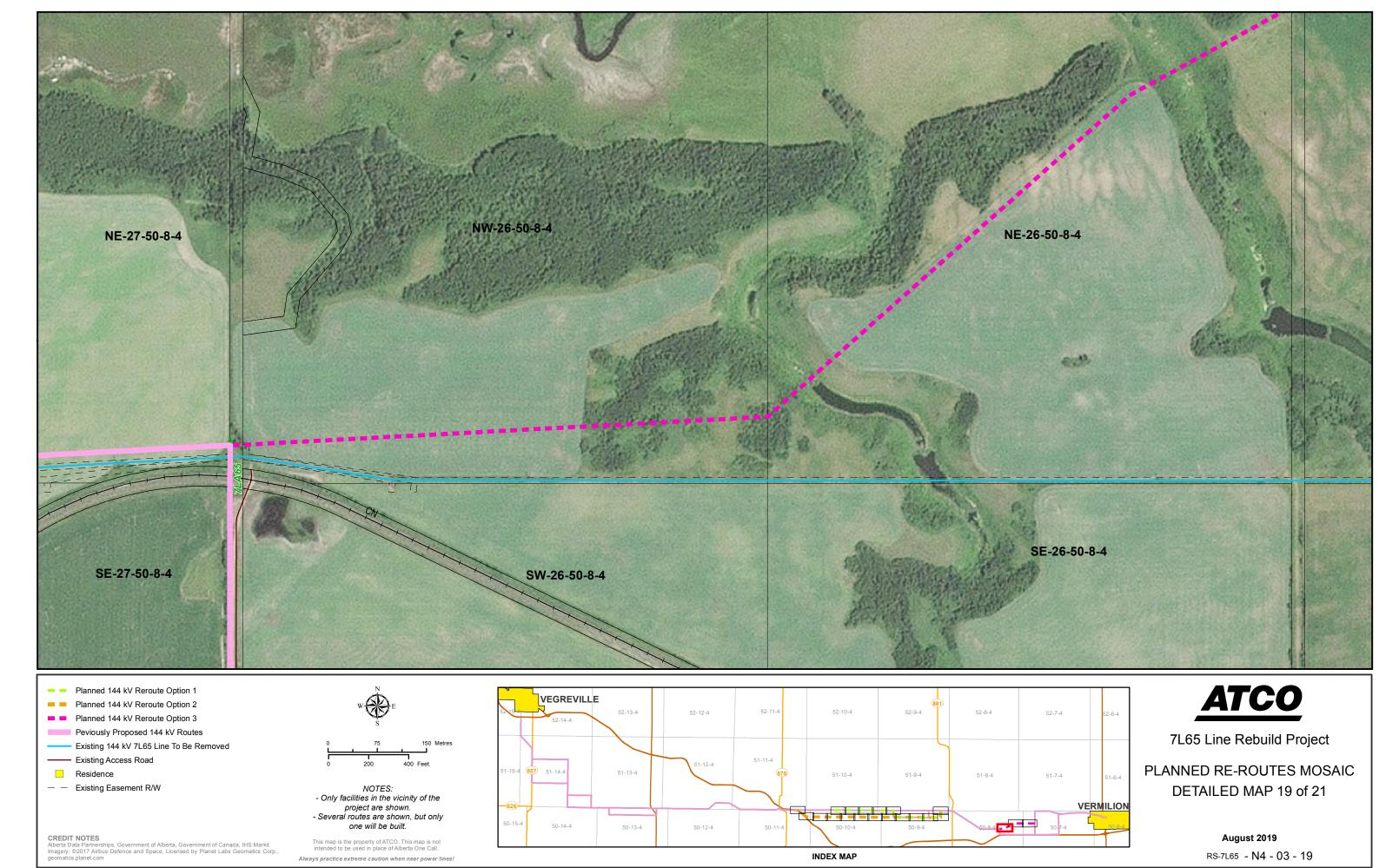
August 2019

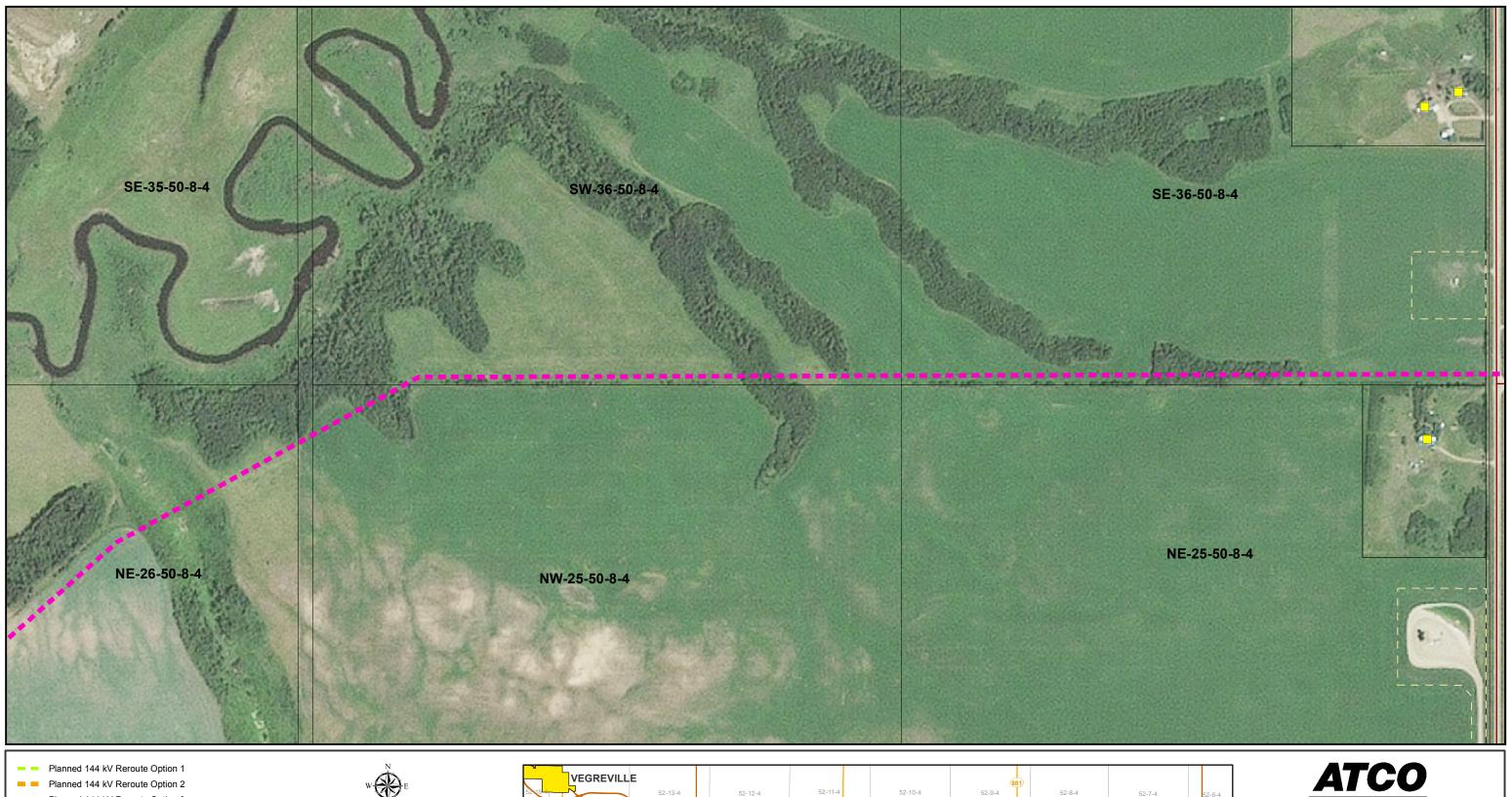


Cartography By: TF / JG Approved By: LJ File Name: 7L65_Rebuild_Reroute_Mosaic_Detail



Cartography By: TF / JG Approved By: LJ File Name: 7L65_Rebuild_Reroute_Mosaic_Detail





Planned 144 kV Reroute Option 3

Peviously Proposed 144 kV Routes

Existing 144 kV 7L65 Line To Be Removed

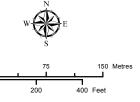
----- Existing Access Road

Residence

— Existing Easement R/W

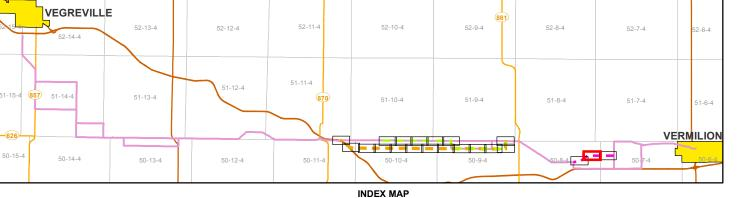
CREDIT NOTES

Alberta Data Partnerships, Government of Alberta, Government of Canada, IHS Markit Imagery: ©2017 Airbus Defence and Space, Licensed by Planet Labs Geomatics Corp. geomatics, planet.com



NOTES: - Only facilities in the vicinity of the project are shown. - Several routes are shown, but only one will be built.

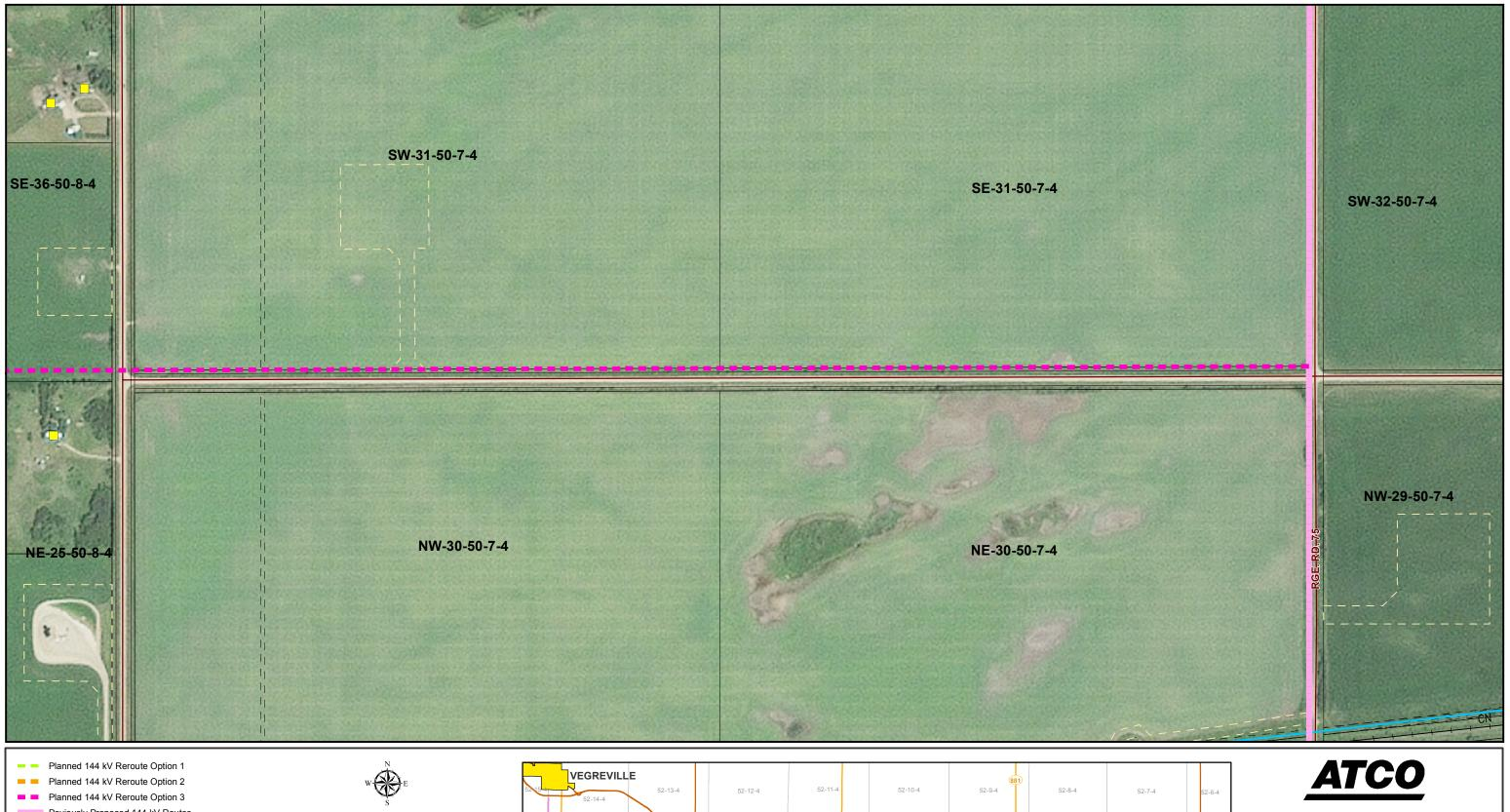
This map is the property of ATCO. This map is not intended to be used in place of Alberta One Call. Always practice extreme caution when near power lines!



7L65 Line Rebuild Project

PLANNED RE-ROUTES MOSAIC DETAILED MAP 20 of 21

August 2019





Peviously Proposed 144 kV Routes Existing 144 kV 7L65 Line To Be Removed

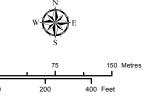
----- Existing Access Road

Residence

— Existing Easement R/W

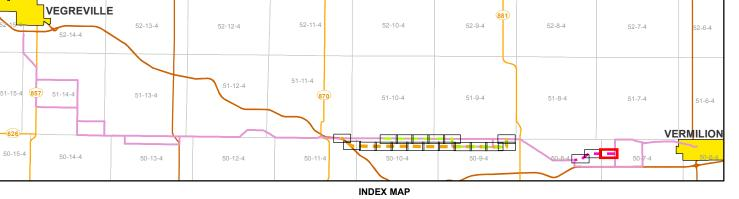
CREDIT NOTES

Alberta Data Partnerships, Government of Alberta, Government of Canada, IHS Markit Imagery: ©2017 Airbus Defence and Space, Licensed by Planet Labs Geomatics Corp. geomatics, planet.com



NOTES: - Only facilities in the vicinity of the project are shown. - Several routes are shown, but only one will be built.

This map is the property of ATCO. This map is not intended to be used in place of Alberta One Call. Always practice extreme caution when near power lines!



7L65 Line Rebuild Project

PLANNED RE-ROUTES MOSAIC DETAILED MAP 21 of 21

August 2019